## Maintenance Technology of Honshu-Shikoku Bridges

-Long-span bridges for more than 200 years-

تقنية صيانة جسور هونشو-شيكوكو

جسور طويلة لأكثر من 200 عام -

#### **World-class Long-span Bridges**

The most important mission of Honshu-Shikoku Bridge Expressway (HSBE) is to play the roll as an artery in Setouchi (Seto Inland Sea) region, through effective maintenance of long-span bridges including the Akashi-Kaikyo Bridge, the world-longest suspension bridge for more than 200 years.







**Tatara Bridge** 

**Seto-Ohashi Bridges** 

**Akashi-Kaikyo Bridge** 

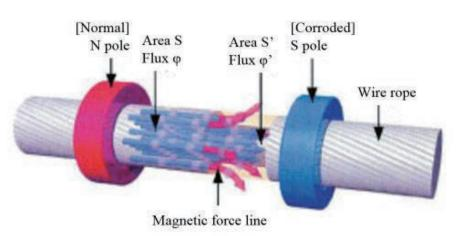
#### **Technology Development**

HSBE is continuously working on technology development for effective and economical maintenance of the bridge assets.

## Non-destructive inspection for suspender ropes

By measuring the amount of magnetic flux along the magnetized suspender rope, reduction of cross section is estimated.





Principle of Main Flux Method

## Cable dehumidification system

By injecting dry air into cable, corrosion of the main cable is prevented.

Main Cable

Air Injection Pipe

Air Injection Cover

Air Exhaust

Cover

Air Exhaust

Air Exhaust

Air Exhaust

Air Exhaust

Air Exhaust

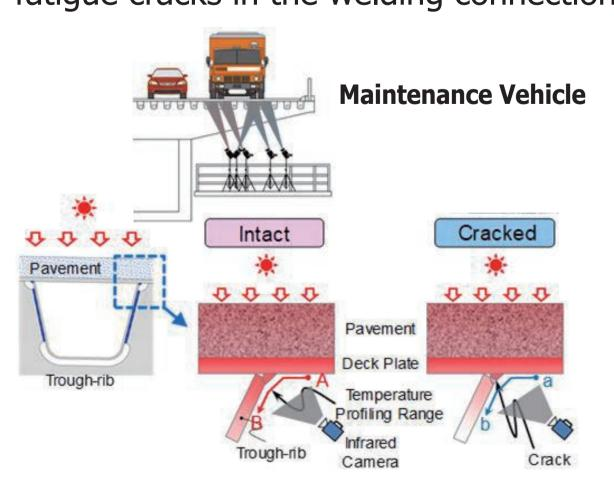
Cover

Dehumidified Air Blowing System

Air Injection Cover

## Detection of fatigue cracks by infrared thermography

By measuring temperature gap through infrared camera, fatigue cracks in the welding connection of steel deck are detected.





Temperature Profile

T(°C)

a Cracked


Temperature

Gap

b X(pixel)

### **Inspection by robot and drone**

Inspection technology is being developed for efficient inspection of massive structures.







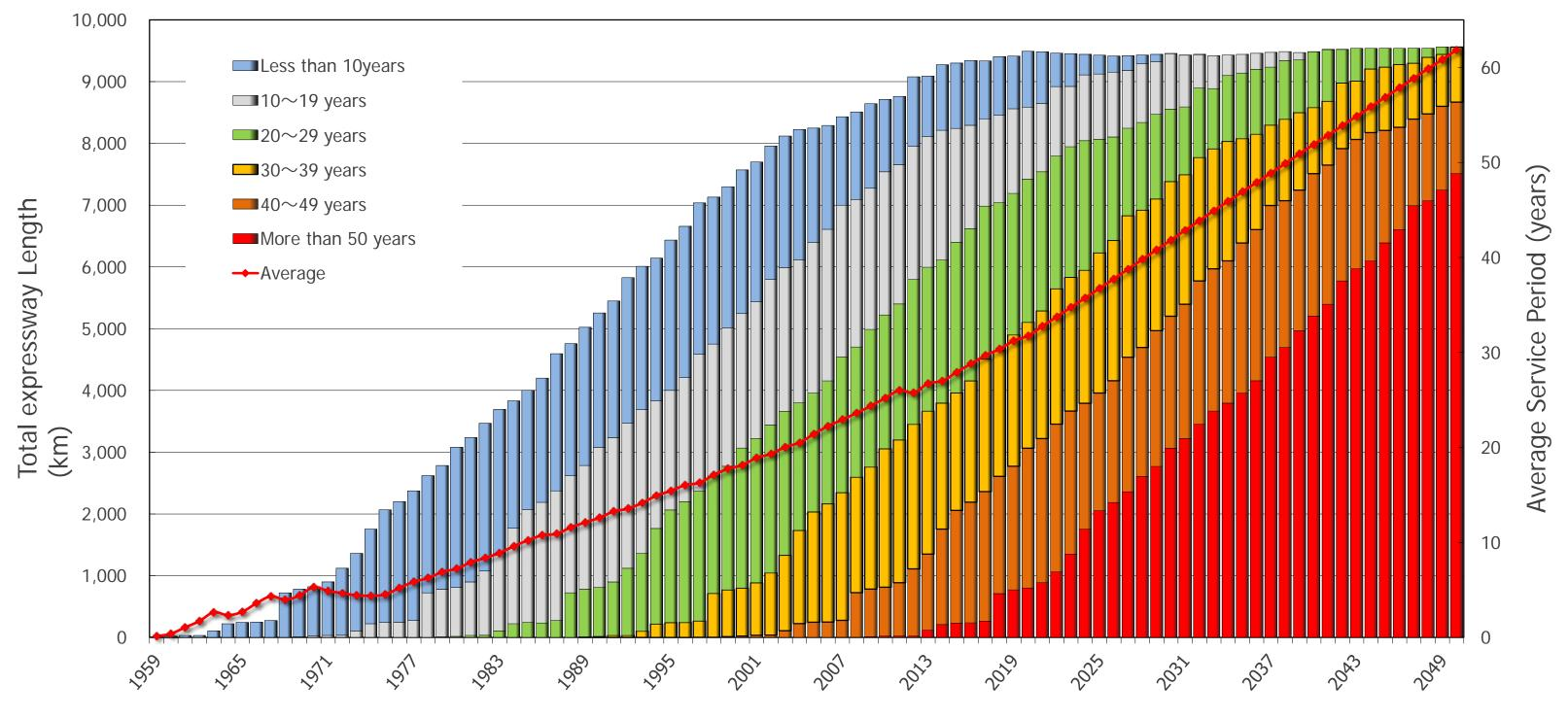
# Ageing Road Assets متقادم

#### **Current situation and problem of expressways**

- ◆ At least 40% of the total expressways-length has been operated for more than 30 years and because of this, the expressways are seriously deteriorated.
- ◆ At least 40% of the total bridge-length and 20% of total tunnel-length were also constructed more than 30 years ago and they are facing increased risk by the aged deterioration.
- ◆ The total vehicle weight is increasing with the increase in the number of large-scale vehicle on the expressways. The expressways are under severe conditions such as increasing in the usage of anti-freezing agent (NaCl) and the increase in the amount of extreme rainfall for a short time.







Elapsed years of the expressway transition







**Concrete free lime** 

Severe environment in snow region

**Damaged Condition** 

# Expressway Renewal Project


### Severe deterioration on slab lower surface



#### Large-scale renovation for bridges

e.g. Replacement of RC concrete slab with PC precast slab















Open to Traffic (1963)

**Deteriorated Structure (2014)** 

**Undergoing Renewal Works (2019)** 

Renewed Segment (planed in 2026)

## Expressway Inspection & Diagnosis

## التفتيش والتشخيص

#### **Road Surface**

One of unique road surface inspection vhiecles, not only can measure rutting, cracking, and flatness ( $\sigma$ 10ft, IRI) but also longitudinal and transverse pavement measurements without making contact with the pavement.

It can smoothly and safely perform all 6 functions at 100km/h without impacting the flow of other traffic.



Crack analysis

(minimum 0.2mm

in width)



**High-Speed Road Surface Measuring Vehicle (Road Tiger)** 

#### **Tunnel Liner**



**Inspection vehicle** 



Filming in a tunnel

#### Tunnel liner inspection vehicle:

It is now possible to obtain a clearer image at a speed of 100km/h by adopting the line sensor camera instead of the conventional video camera. In addition, because the photographing illumination using LED infrared illumination is not visible to the naked eye, it no longer influences on the passing vehicles on the opposite direction. Moreover, this vehicle automatically identifies the cracks by the captured image.

#### Bridge

#### Digital camera/video camera system - Crack inspection:

High definition images taken by digital camera or video camera makes it possible to inspect the surface of a structure in the same way as the close visual inspection. Through a computer analysis of the images, the clacks are automatically detected.

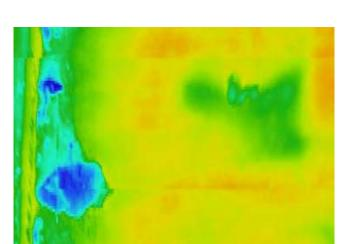
## Infrared Camera System – Delaminations /spill inspection:

The infrared camera system takes images which is analyzed automatically and displays the damage level in three stages. Because damages are objectively analyzed by software, bias or oversight in measuring caused by skill difference can be prevented. In addition, this system helps to create a research report since the detected results are easily captured on spreadsheets or word processing software. This system has gotten track records in the U.S.






**Bridge inspection using Infrared Camera System** 



Infrared thermal image



Damage is detected by computer analysis



Bridge inspection using Digital Camera System



Automatic crack-analysis by computer



Video Camera System

# Disaster Management الوقاية من الكوارث

#### **Disaster Prevention**

#### Disaster caused by extreme rainfall for a short time



#### Ground anchor

New type of anchor installation filling up traditional anchor with inadequate anticorrosion function New type of anchor

#### **♦** Slope Protection Work

Measures against land slide



#### The recovery of the Tomei expressway in Makinohara area

Immediately after the Surugawan earthquake, NEXCO-Central started emergency checkup and stopgap recovery, and 4 days later, finished temporary recovery for general traffic.







Aug. 11th 2009

Aug. 15th 2009 (4 days later)

#### Earthquake Museum for educational assistance on disaster prevention

Great Hanshin-Awaji Earthquake occurred in January 1995, took precious lives and destroyed cherished livings of local communities. Earthquake Museum conveys how Hanshin Expressway responded in the 623 days to complete the restoration of the expressway system. It displays damaged structures and introduces new technologies and various activities which put into practice based on the lessons including disaster management support and educational assistance for disaster prevention.



#### Use of rest areas as disaster-management bases

In the Great East Japan Earthquake, the Self-Defense Forces and firefighters heading to stricken areas used expressway rest areas as relay and support bases. Based on this experience and various issues, authorities are bolstering their disaster-response capabilities across Japan to respond effectively and efficiently to emergencies, using Moriya SA on the Joban Expressway as their model.

◆ Moriya Service Area (Southbound) on Joban Expressway, as a disaster management base



of interruption of water



### (1st Floor)

The food court layout can be rearrange for use as a disaster management office, under disaster situations

- Electrical power outlets and T\ antenna terminals are installed
- Large monitors and whiteboards are installed



**General situation** 

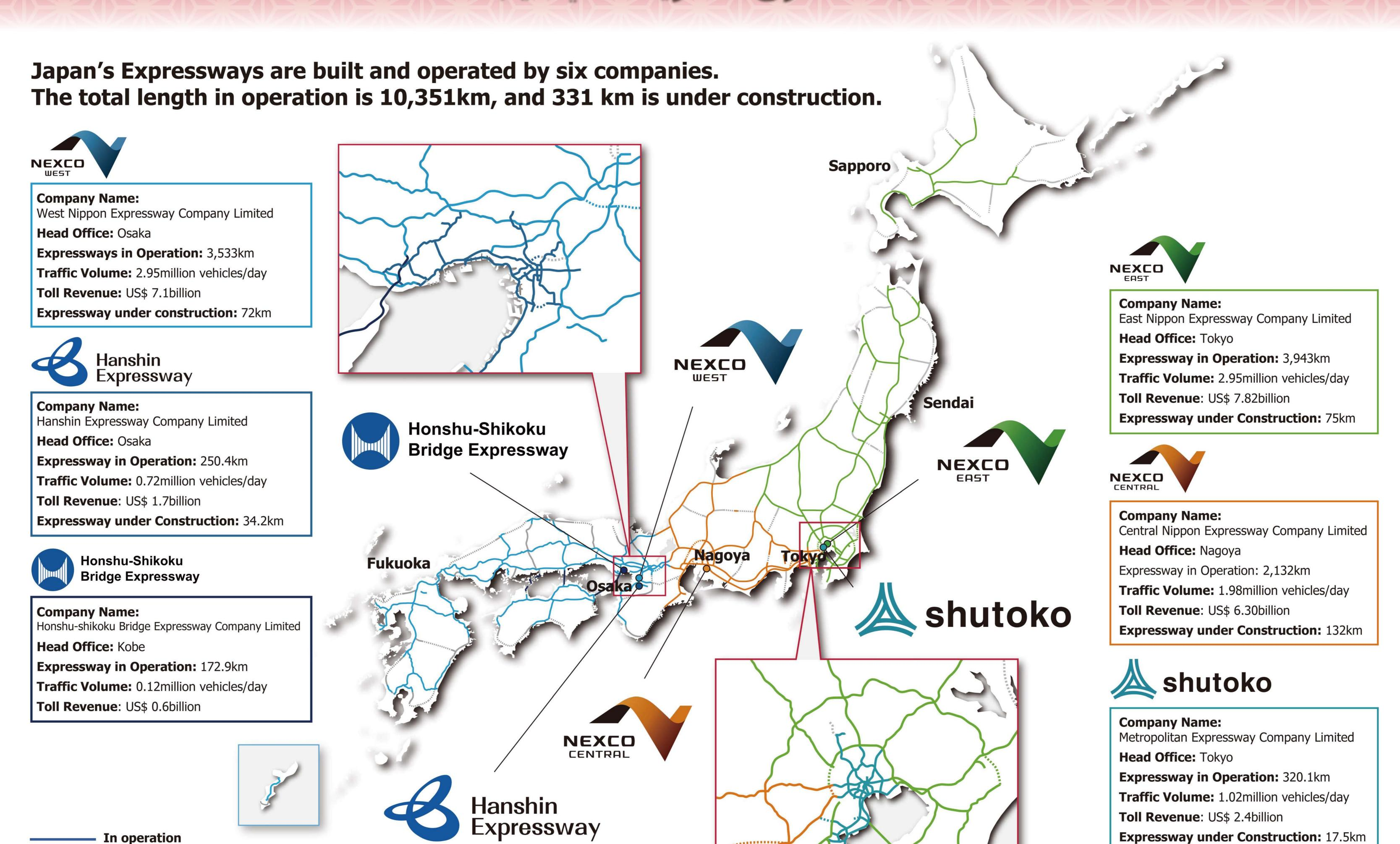


**Emergency situation** 



## Expressway Network in Japan

شبكة الطرق السريعة في اليابان



As of JULY 1<sup>st</sup>, 2019

**Under construction** 

Note: Revenue is for year ended March 31, 2019 and calculated by the exchange rate of 110 JPY for 1 US\$